

Natural Burial Ground Land north of Turners Hill Road, Turners Hill, West Sussex

Legend Existing Mature Trees to be Retained and Protected Existing trees to be retained and protected on site in accordance with BS 5837:2012 - 'Trees in Relation to

Proposed - Translocation of Existing Hedgeline Existing hedgeline to be set back to form visibility splays and replanted to retain existing landscape amenity to the Turners Hill Road highway corridor, Hedgerow to


be bolstered with locally prominent native species tree planting in accordance with the West Sussex Landscape Management Guidelines, reinforcing the local landscape Proposed Native Species Tree Planting
Proposed native species tree planting to the development site boundaries mitigating glimpsed views across the southern and western boundaries. Tree planting to include native species stock of mixed stock size allowing

wooded landscape character. Proposed Understorey and Woodland Edge Planting oposed native species understorey shrub and herbaceous perennial planting to the southern and western replanted hedgeline, diffusing passing glimpsed views of the development proposals, providing forage and nesting habitat and increasing ecological connectivity to the site.

UK Provenance Wildflower Grassland The site is to be extensively seeded with native species wildflower grassland suited to the local soil type. wildflower rassland to attract insects and invertebrates p forage opportunity for protected species of Birds, Reptiles and Bats. Proposed woodland planting to be established

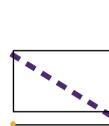


Proposed visitor car park area to include feature planting bays with specimen tree and shrub planting.

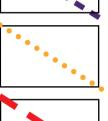


Proposed Visitor Car Park Proposed visitor car park area. Visitor parking to comprise provision for 20 no. vehicle parking bays with 2 no. additional parking bays for disabled access. Car park to be Resin-bonded gravel surface treatment.

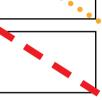
Proposed Visitor Building
Proposed singe storey visitor building to be constructed in a traditional rural vernacular replicating the context and setting of the rural Turners Hill locality



Existing Public Right of Way Footpath to be maintained and polstered with native species tree planting emphasisiing the



Proposed visibility splay. Existing hedgeline to be set back and replanted to accommodate highway standard requirements. Newly formed verge to be seeded with uk



Proposed - Phase One Development Site Boundary.

be implemented within Year One.

For further details of the Landscape proposals for the Land north of Turners Hill Road - Natural Burial Site refer to;

- LLD787 / 01 - Location Plan - Development Phasing - LLD787 / 02 - Illustrative Landscape Proposals - Phase 01 - LLD787 / 04 - Landscape Planting Matrix - LLD787 Ecological and Landscape Design Strategy and Outline


Planting Specification.

PLANNING ISSUE

Rev	Description	Date	Initials
02	Planning Issue	01.15	KM

Lizard Landscape Design

Lizard Landscape Design 19 Broadwater Street East West Sussex **BN14 9AA** Tel: 01903 216033 Fax: 01903 214777 Email: lizard.landscape@btconnect.com



Project Title

Land north of Turners Hill Road **Natural Burial Ground - Turners Hill**

Drawing Title

Ecological and Landscape Masterplan Strategy - Phase One

1:500@A1

23/12/14

Drawing No **LLD787 / 03** Filepath LLD787/InDesign

KM